# ASCOBANS Conservation Plan for Harbour Porpoises (*Phocoena phocoena* L.) in the North Sea

Sinéad Murphy & Eunice Pinn



# ASCOBANS Conservation Plan for Harbour Porpoises (Phocoena phocoena L.) in the North Sea

Draft Revision (August 2023)



## Two review periods for the North Sea Group:

1<sup>st</sup> draft – 2<sup>nd</sup> Feb – 27<sup>th</sup> March 2023 2<sup>nd</sup> draft – 13<sup>th</sup> - 31<sup>st</sup> July 2023

### Some of the documents reviewed

- 2009 North Sea Conservation Plan for the harbour porpoise
- All other current ASCOBANS conservation plans
  - Harbour Porpoise Jastarnia Plan
  - Harbour Porpoise 'Gap area' Plan
  - Common Dolphin Species Action Plan
- Last 5 years of meeting reports from the North Sea Group
- Progress Reports of the North Sea Conservation Plan from 2018 2021 (2022 progress report was not available at the time)
- Focused on "Key conclusions and recommendations" under each Action, "Summary of Progress in Implementation of the Plan", and "Priority Recommendations" and "Priority Recommendations from the ASCOBANS North Sea Group"
- ASCOBANS Resolutions
- Reports of ASCOBANS working groups, e.g. Resource depletion working group etc.
- Among others... reports from ICES and OSPAR, and the IMR-NAMMCO Status Report for Harbour Porpoises in the North Sea

#### JOINT IMR/NAMMCO INTERNATIONAL WORKSHOP ON THE STATUS OF HARBOUR PORPOISES IN THE NORTH ATLANTIC

#### Area Status Report

#### North Sea

Compiled by S. Murphy<sup>1</sup>, J. Tougaard<sup>2</sup>, P.G.H. Evans<sup>3</sup>, F. Caurant<sup>4</sup> and P.S. Hammond<sup>5</sup>

- 1 Galway-Mayo Institute of Technology, Ireland
- 2 Aarhus University, Denmark
- 3 Sea Watch Foundation/Bangor University, UK
- <sup>4</sup> Centre d'Etudes Biologiques de Chizé, France
- 3 University of St. Andrews, UK

#### 1. IDENTIFICATION OF ASSESSMENT UNITS WITHIN EACH SUB-AREA

One continuous harbour porpoise population has been reported to exist ranging from waters off Norway to the northern Bay of Biscay based on genetic analysis of 10 microsatellite loci and 752 individuals (Fontaine et al. 2007). Fontaine et al. (2014, 2017) reported significant isolation by distance within the region, i.e. increasing genetic differentiation with geographic distance that was more apparent in the southern extent of their range. A distinct sub-species *Phocoena phocoena meridionalis* of a larger-sized morphotype has been proposed, with two genetically distinct populations inhabiting Iberian and Mauritian waters (Fontaine et al. 2014).

The ASCOBANS/HELCOM small cetacean population structure workshop considered "a few generations (equivalent to low tens of years) as the appropriate time frame for defining a management unit, and we identify a MU as a group of individuals for which there are different lines of complementary evidence suggesting reduced exchange (migration/dispersal) rates", i.e. a maximum of 10% migration per generation (Evans and Teilmann 2009). Within the North-east Atlantic, the ICES WGMME (2013, 2014) delineated five management units (MU) (or assessment units (AU) under the MSFD), including the (1) Kattegat and Belt Seas, (2) North Sea, (3) West Scotland, (4) Celtic and Irish Seas (including French Atlantic waters), and (5) Iberian Peninsula (see Figure 1a). Delineations of the five MUs/AUs were based partially on genetic analysis as well as measurements of time-integrated ecological tracers and morphological differences – though limited data were available from porpoises inhabiting waters off the west of Scotland and delineation was based more on the extent of anthropogenic activities (IAMMWG 2015). More recent genetic analysis further supported separation of porpoises in the Celtic Sea and French Atlantic waters, with the Irish Sea as a transition zone between admixed and non-admixed North Sea porpoises. However, it did not justify a western Scotland AU based on genetic structure alone (Fontaine et al. 2017). Both Fontaine et al. (2014) and Fontaine et al. (2017) showed no genetic distinction between the porpoises from the Atlantic coasts of Ireland and north-western Scotland.

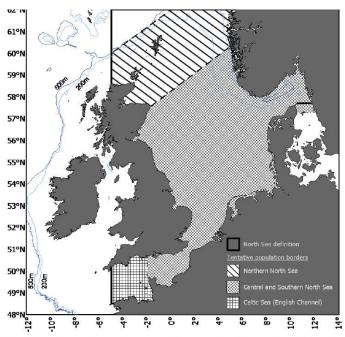
Executive Summary	4
Summary of Actions	5
1. Introduction	6
1.1. Necessity for a Conservation Plan	6
1.2. Overall objective of the Conservation Plan	6
1.3. Development of the Conservation Plan	7
1.4. Coordination and Governance of the Conservation Plan	7
2. Legal framework	8
3. Biology and status of Harbour Porpoise	8
3.1. Summary of biology and ecology	8
3.2. Abundance and distribution	13
4. Pressures	20
4.1. Summary of pressures	20
4.2. Attributes of the population for monitoring, mitigation and research	25
5. Conservation Status	26
5.1. Critical Habitats	27
5.2. Dealing with inadequate data	28
6. Actions	29
6.1. Summary of Actions	29
6.2. Actions and Tasks	30
7. Public awareness and capacity building	42
7.1. Public awareness tasks	42
Annex 1: International Conventions and Agreements	43
Annex 2: UK and Norway National Legislation	49
Annex 3: Summary of pressure information	51
References	64

### 1.2 Overall objective of the Conservation Plan

A conservation plan must have measurable objectives by which its success or failure can be evaluated regularly, and to ensure that required changes are identified and actioned promptly. Failure to monitor progress will result in inaction and subsequent failure of the Conservation Plan. Integral and essential to the plan are, therefore, monitoring of:

- regional and overall trends in the North Sea harbour porpoise management unit;
- human activities identified to pose potential risk to the species;
- implementation of mitigation measures and;
- the assessment of effectiveness of those measures.

ASCOBANS intermediate conservation objective aims to 'restore and/or maintain biological or management stocks of small cetaceans at the level they would reach when there is the lowest possible anthropogenic influence' with 'a suitable short-term practical sub-objective to restore and/or maintain stocks/populations to 80% or more of the carrying capacity' (ASCOBANS, 1997). To work towards achieving this intermediate goal, the Conservation Plan identifies the key pressures and threats facing the management unit, gaps in evidence and information, and proposes actions necessary to achieve the goal of maintaining the management unit and population at a favourable conservation status. These actions include coordination of monitoring programmes on direct and indirect pressures, including bycatch, marine pollution and anthropogenic noise, to allow a full assessment of the effects on the management unit. The actions in this Conservation Plan also complement and support wider measures for small cetaceans in the North-east Atlantic.



**Figure 1**: Map of the North Sea as defined at the 5<sup>th</sup> International Conference on the Protection of the North Sea in Bergen, Norway, 20 – 21 March 2002, showing the tentative harbour porpoise population borders. Note that the ASCOBANS agreement area does not cover all of the North Sea.

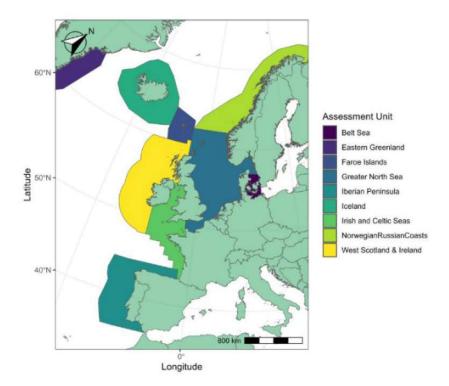


Figure 2b: Map of the assessment areas for Harbour Porpoise adopted by OSPAR for the European North Atlantic. Taken from Geelhoed et al., (2022).

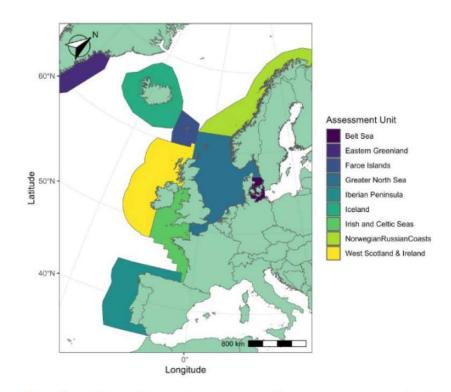


Figure 2b: Map of the assessment areas for Harbour Porpoise adopted by OSPAR for the European North Atlantic. Taken from Geelhoed et al., (2022).

# Slight revision of boundaries to the North Sea harbour porpoise MU

- proposing to employ boundaries recommended for the Greater North Sea harbour porpoise Assessment Area by IMR-NAMMCO (2020)
- boundaries also employed by OSPAR for the harbour porpoise Greater North Sea Assessment unit

# ASCOBANS Conservation Plan for Harbour Porpoises (*Phocoena phocoena* L.) in the North Sea 2009

Action 1	Implementation of the Conservation Plan: co-ordinator and Steering Committee
Action 2	Implementation of existing regulations on bycatch of cetaceans
Action 3	Establishment of bycatch observation programmes on small vessel (<15m) and recreational fisheries
Action 4	Regular evaluation of all fisheries with respect to extent of harbour porpoise bycatch
Action 5	Review of current pingers, development of alternative pingers and gear modifications
Action 6	Finalise a management procedure approach for determining maximum allowable bycatch
	limits in the region
Action 7	Monitoring trends in distribution and abundance of harbour porpoises in the region
Action 8	Review of the stock structure of harbour porpoises in the region
Action 9	Collection of incidental porpoise catch data through stranding networks
Action 10	Investigation of the health, nutritional status and diet of harbour porpoises in the region
Action 11	Investigation of the effects of anthropogenic sounds on harbour porpoises
Action 12	Collection and archiving of data on anthropogenic activities and development of a GIS

Implementation of the Conservation Plan: co-ordinator and Steering Committee

Implementation of existing regulations on bycatch of cetaceans

Establishment of bycatch observation programmes on small vessel (<15m) and recreational fisheries

Regular evaluation of all fisheries with respect to extent of harbour porpoise bycatch

Review of current pingers, development of alternative pingers and gear modifications

Finalise a management procedure approach for determining maximum allowable bycatch limits in the region

Monitoring trends in distribution and abundance of harbour porpoises in the region

Review of the stock structure of harbour porpoises in the region

Collection of incidental porpoise catch data through stranding networks

Investigation of the health, nutritional status and diet of harbour porpoises in the region

Investigation of the effects of anthropogenic sounds on harbour porpoises

Collection and archiving of data on anthropogenic activities and development of a GIS

### **Revised CP Actions 2023**

Identify the priority bycatch issues and relevant stakeholders

Improve estimates of bycatch rates to support development of conservation strategy

Implement and assess pinger and other mitigation measures to reduce bycatch

Implement a wide-scale surveillance programme to monitor trends in distribution and abundance in the Greater North Sea

Improve understanding of causes of seasonal and annual variation in abundance and distribution, particularly in relation to human activities and environmental change, to facilitate the consideration of the species within marine spatial plans

Monitor health and nutritional status, diet, life history parameters, and causes of mortality

Further our understanding on population structure

Improve understanding of and develop mitigation for the risks of anthropogenic sound

Ensure screening and assessment of the occurrence and effects of hazardous substances

Monitor for potential increases in anthropogenic activities that lead to incidences of death, injury or adverse health effects

### Action MIT-01: Implement and assess pinger and other mitigation measures to reduce bycatch

Priority: ESSENTIAL Mitigation Measure Action

Constraints: Political will, socio-economic cost and willingness of industry.

#### **Description of action**

The use of pingers in certain static net fisheries was mandated through EU Regulation 812/2004. This regulation has since been repealed and the requirements incorporated into EU Data Collection Framework Regulation 2017/10048 and the EU Implementing Regulation 2019/12419. Today, the legislative emphasis is on international commitments for protected species, incorporating all fisheries that may have a negative impact. This also reflects the requirements of the EU Habitats Directive for monitoring of bycatch and implementing mitigation measures where there is a negative impact on conservation status. The UK requires the use of pingers in those fisheries where it was originally mandated. Any other vessel (e.g. all inshore vessels) is required to obtain a license to use pingers. In contrast, all coastal gillnet vessels are required to use pingers in Norway to reduce bycatch.

Since their introduction, it has become clear that pingers are very effective in some fisheries but not in others (ICES WGBYC 2020, Lusseau et al. 2023). There is also a need to further understand the contradictory evidence on the possible effects of habituation and habitat exclusion in relation to pinger deployment. Given these concerns, the use of alternative gear types is often advocated (Leaper and Calderan 2018, Read 2021). However, due to the cost of switching gear, relicensing a vessel and learning to fish using a different technique, this approach is unviable for many smaller vessels (Ryan et al. 2022). A focus on gear adaptation has therefore been advocated by industry.

The ultimate aim for the development of any mitigation measure is to ensure universal acceptance by all stakeholders (and hence better implementation) of mitigation measures to reduce Harbour Porpoise bycatch.

#### Tasks

- 1. Implement mitigation measures that have shown to produce a significant bycatch reduction and that are appropriate to the nature of the vessels and their size, with subsequent monitoring to ensure effectiveness and the ongoing need to meet the agreed objectives of Resolution 8.5 (Rev.MOP9). It may be necessary to undertake an Environmental Risk Assessment for the implementation of pingers en masse.
- 2. Collaborate with the industry to develop and test mitigation measures (including modifications to fishing gear and fishing practices; pinger-related technology and deployment (e.g. interactive pingers, less pingers per length of net), and alternative porpoise alerting passive and active devices) and develop a framework for the critical evaluation of pinger, gear modification and other mitigation measures to identify effectiveness in the reduction of bycatch to meet the agreed objectives of Resolution 8.5 (Rev.MOP9).
- Support research evaluating the behaviour of Harbour Porpoises around fishing gear, especially static nets, including their sensory capabilities and auditory health, for a better understanding of factors leading to bycatch.
- 4. Prevent, retrieve, and recycle derelict ("ghost") fishing gear, with focus on high-density areas of Harbour Porpoises as agreed by Resolution 9.3. This will require authorities to provide appropriate facilities to ensure gear is recycled and to prevent disposal of at sea.

#### Actors

Conservation Plan Coordinator/Steering Group and ASCOBANS-ACCOBAMS JBWG, with support from Range States and Parties to ASCOBANS, fisheries authorities and scientists.

Implementation of the Conservation Plan: co-ordinator and Steering Committee

Implementation of existing regulations on bycatch of cetaceans

Establishment of bycatch observation programmes on small vessel (<15m) and recreational fisheries

Regular evaluation of all fisheries with respect to extent of harbour porpoise bycatch

Review of current pingers, development of alternative pingers and gear modifications

Finalise a management procedure approach for determining maximum allowable bycatch limits in the region

Monitoring trends in distribution and abundance of harbour porpoises in the region

Review of the stock structure of harbour porpoises in the region

Collection of incidental porpoise catch data through stranding networks

Investigation of the health, nutritional status and diet of harbour porpoises in the region

Investigation of the effects of anthropogenic sounds on harbour porpoises

Collection and archiving of data on anthropogenic activities and development of a GIS

### **Revised CP Actions 2023**

Identify the priority bycatch issues and relevant stakeholders

Improve estimates of bycatch rates to support development of conservation strategy

Implement and assess pinger and other mitigation measures to reduce bycatch

Implement a wide-scale surveillance programme to monitor trends in distribution and abundance in the Greater North Sea

Improve understanding of causes of seasonal and annual variation in abundance and distribution, particularly in relation to human activities and environmental change, to facilitate the consideration of the species within marine spatial plans

Monitor health and nutritional status, diet, life history parameters, and causes of mortality

Further our understanding on population structure

Improve understanding of and develop mitigation for the risks of anthropogenic sound

Ensure screening and assessment of the occurrence and effects of hazardous substances

Monitor for potential increases in anthropogenic activities that lead to incidences of death, injury or adverse health effects

Implementation of the Conservation Plan: co-ordinator and Steering Committee

Implementation of existing regulations on bycatch of cetaceans

Establishment of bycatch observation programmes on small vessel (<15m) and recreational fisheries

Regular evaluation of all fisheries with respect to extent of harbour porpoise bycatch

Review of current pingers, development of alternative pingers and gear modifications

Finalise a management procedure approach for determining maximum allowable bycatch limits in the region

Monitoring trends in distribution and abundance of harbour porpoises in the region

Review of the stock structure of harbour porpoises in the region

Collection of incidental porpoise catch data through stranding networks

Investigation of the health, nutritional status and diet of harbour porpoises in the region

Investigation of the effects of anthropogenic sounds on harbour porpoises

Collection and archiving of data on anthropogenic activities and development of a GIS

### **Revised CP Actions 2023**

Identify the priority bycatch issues and relevant stakeholders

Improve estimates of bycatch rates to support development of conservation strategy

Implement and assess pinger and other mitigation measures to reduce bycatch

Implement a wide-scale surveillance programme to monitor trends in distribution and abundance in the Greater North Sea

Improve understanding of causes of seasonal and annual variation in abundance and distribution, particularly in relation to human activities and environmental change, to facilitate the consideration of the species within marine spatial plans

Monitor health and nutritional status, diet, life history parameters, and causes of mortality

Further our understanding on population structure

Improve understanding of and develop mitigation for the risks of anthropogenic sound

Ensure screening and assessment of the occurrence and effects of hazardous substances

Monitor for potential increases in anthropogenic activities that lead to incidences of death, injury or adverse health effects

Implementation of the Conservation Plan: co-ordinator and Steering Committee

Implementation of existing regulations on bycatch of cetaceans

Establishment of bycatch observation programmes on small vessel (<15m) and recreational fisheries

Regular evaluation of all fisheries with respect to extent of harbour porpoise bycatch

Review of current pingers, development of alternative pingers and gear modifications

Finalise a management procedure approach for determining maximum allowable bycatch limits in the region

Monitoring trends in distribution and abundance of harbour porpoises in the region

Review of the stock structure of harbour porpoises in the region

Collection of incidental porpoise catch data through stranding networks

Investigation of the health, nutritional status and diet of harbour porpoises in the region

Investigation of the effects of anthropogenic sounds on harbour porpoises

Collection and archiving of data on anthropogenic activities and development of a GIS

### **Revised CP Actions**

Identify the priority bycatch issues and relevant stakeholders

Improve estimates of bycatch rates to support development of conservation strategy

Implement and assess pinger and other mitigation measures to reduce bycatch

Implement a wide-scale surveillance programme to monitor trends in distribution and abundance in the Greater North Sea

Improve understanding of causes of seasonal and annual variation in abundance and distribution, particularly in relation to human activities and environmental change, to facilitate the consideration of the species within marine spatial plans

Monitor health and nutritional status, diet, life history parameters, and causes of mortality

Further our understanding on population structure

Improve understanding of and develop mitigation for the risks of anthropogenic sound

Ensure screening and assessment of the occurrence and effects of hazardous substances

Monitor for potential increases in anthropogenic activities that lead to incidences of death, injury or adverse health effects

### Action RES-01: Identify the priority issues and relevant stakeholders

- 1. Implement the management framework procedure developed through OSPAR's M6 Biodiversity Common Indicator 'Marine Mammal Bycatch', and progress development of suitable indicators of bycatch for the Harbour Porpoise with other fora, which will aid EU Member States in meeting requirements of the MSFD as well as agreed objectives of Resolution 8.5 (Rev.MOP9)
- 2. Collaborate on the development of programmes of measures under the MSFD, to ensure that suitable indicators of bycatch achieve their stated objective.
- 3. Facilitate the identification of factors influencing bycatch rates; including an assessment of temporal (seasonal) and spatial, gear characteristics, fishing practices and target/non-target species.
- 4. Facilitate research in order to assess evidence of bycatch selectivity of age-sex groups in different fishing operations (e.g. gears, target species, seasons), with the inclusion of those data within a population viability analysis.
- 5. Monitor causes of death in the population through strandings programmes for aiding assessments of spatio-temporal relationships and trends in bycatch, aiding implementation of the agreed objectives of Resolution 8.10 (Rev.MOP9).
- 6. Represent ASCOBANS and the North Sea Plan at meetings of NANSEA and the North Sea Regional Advisory Council, as well as engagement with Parties' fisheries administrations.

Implementation of the Conservation Plan: co-ordinator and Steering Committee

Implementation of existing regulations on bycatch of cetaceans

Establishment of bycatch observation programmes on small vessel (<15m) and recreational fisheries

Regular evaluation of all fisheries with respect to extent of harbour porpoise bycatch

Review of current pingers, development of alternative pingers and gear modifications

Finalise a management procedure approach for determining maximum allowable bycatch limits in the region

Monitoring trends in distribution and abundance of harbour porpoises in the region

Review of the stock structure of harbour porpoises in the region

Collection of incidental porpoise catch data through stranding networks

Investigation of the health, nutritional status and diet of harbour porpoises in the region

Investigation of the effects of anthropogenic sounds on harbour porpoises

Collection and archiving of data on anthropogenic activities and development of a GIS

### **Revised CP Actions**

Identify the priority bycatch issues and relevant stakeholders

Improve estimates of bycatch rates to support development of conservation strategy

Implement and assess pinger and other mitigation measures to reduce bycatch

Implement a wide-scale surveillance programme to monitor trends in distribution and abundance in the Greater North Sea

Improve understanding of causes of seasonal and annual variation in abundance and distribution, particularly in relation to human activities and environmental change, to facilitate the consideration of the species within marine spatial plans

Monitor health and nutritional status, diet, life history parameters, and causes of mortality

Further our understanding on population structure

Improve understanding of and develop mitigation for the risks of anthropogenic sound

Ensure screening and assessment of the occurrence and effects of hazardous substances

Monitor for potential increases in anthropogenic activities that lead to incidences of death, injury or adverse health effects

# Action RES-02: Improve estimates of bycatch rates to support development of conservation strategy

- 1. Drive coordination of bycatch monitoring observer programmes across Parties and non-Party Range States, ensuring that monitoring programmes have been designed appropriately, with a sufficient level of monitoring to produce robust and unbiased estimates of bycatch with confidence intervals. Because bycatch is a relatively rare event, there is also a need to agree how best to design and implement effective monitoring programmes.
- 2. Identify and monitor bycatch rate in medium-to-high-risk static net and other fisheries with a medium-to-high risk of Harbour Porpoise bycatch in order to ascertain more accurate assessments of bycatch rates to meet the agreed objectives of Resolution 3.3, Resolution 8.5 (Rev.MOP9).
- 3. Increase reliability of fishing effort data including for small vessels (<12 m) and recreational fisheries and continue evaluating appropriate fishing effort metrics for calculating bycatch rates, supporting the wider work of ICES. This involves, working nationally (e.g. through work plans) and regionally (through Regional Coordination Groups) to improve quality and availability of fishing effort data (e.g. by region, gear type, net length, vessel size category, season, and country).
- 4. Support innovative monitoring methods, e.g. REM, particularly for use on smaller vessels (<12 m) where the placing of onboard observers is not feasible, and liaise with ICES WGBYC on how best these data should be collated and assessed as different monitoring methods will have different levels of uncertainty.

Implementation of the Conservation Plan: co-ordinator and Steering Committee

Implementation of existing regulations on bycatch of cetaceans

Establishment of bycatch observation programmes on small vessel (<15m) and recreational fisheries

Regular evaluation of all fisheries with respect to extent of harbour porpoise bycatch

Review of current pingers, development of alternative pingers and gear modifications

Finalise a management procedure approach for determining maximum allowable bycatch limits in the region

Monitoring trends in distribution and abundance of harbour porpoises in the region

Review of the stock structure of harbour porpoises in the region

Collection of incidental porpoise catch data through stranding networks

Investigation of the health, nutritional status and diet of harbour porpoises in the region

Investigation of the effects of anthropogenic sounds on harbour porpoises

Collection and archiving of data on anthropogenic activities and development of a GIS

### **Revised CP Actions**

Identify the priority bycatch issues and relevant stakeholders

Improve estimates of bycatch rates to support development of conservation strategy

Implement and assess pinger and other mitigation measures to reduce bycatch

Implement a wide-scale surveillance programme to monitor trends in distribution and abundance in the Greater North Sea

Improve understanding of causes of seasonal and annual variation in abundance and distribution, particularly in relation to human activities and environmental change, to facilitate the consideration of the species within marine spatial plans

Monitor health and nutritional status, diet, life history parameters, and causes of mortality

Further our understanding on population structure

Improve understanding of and develop mitigation for the risks of anthropogenic sound

Ensure screening and assessment of the occurrence and effects of hazardous substances

Monitor for potential increases in anthropogenic activities that lead to incidences of death, injury or adverse health effects

# Action MIT-01: Implement and assess pinger and other mitigation measures to reduce bycatch

- 1. Implement mitigation measures that have shown to produce a significant bycatch reduction and that are appropriate to the nature of the vessels and their size, with subsequent monitoring to ensure effectiveness and the ongoing need to meet the agreed objectives of Resolution 8.5 (Rev.MOP9). It may be necessary to undertake an Environmental Risk Assessment for the implementation of pingers *en masse*.
- 2. Collaborate with the industry to develop and test mitigation measures (including modifications to fishing gear and fishing practices; pinger-related technology and deployment (e.g. interactive pingers, less pingers per length of net), and alternative porpoise alerting passive and active devices) and develop a framework for the critical evaluation of pinger, gear modification and other mitigation measures to identify effectiveness in the reduction of bycatch to meet the agreed objectives of Resolution 8.5 (Rev.MOP9).
- 3. Support research evaluating the behaviour of Harbour Porpoises around fishing gear, especially static nets, including their sensory capabilities and auditory health, for a better understanding of factors leading to bycatch.
- 4. Prevent, retrieve, and recycle derelict ("ghost") fishing gear, with focus on high-density areas of Harbour Porpoises as agreed by Resolution 9.3. This will require authorities to provide appropriate facilities to ensure gear is recycled and to prevent disposal of at sea.

Implementation of the Conservation Plan: co-ordinator and Steering Committee

Implementation of existing regulations on bycatch of cetaceans

Establishment of bycatch observation programmes on small vessel (<15m) and recreational fisheries

Regular evaluation of all fisheries with respect to extent of harbour porpoise bycatch

Review of current pingers, development of alternative pingers and gear modifications

Finalise a management procedure approach for determining maximum allowable bycatch limits in the region

Monitoring trends in distribution and abundance of harbour porpoises in the region

Review of the stock structure of harbour porpoises in the region

Collection of incidental porpoise catch data through stranding networks

Investigation of the health, nutritional status and diet of harbour porpoises in the region

Investigation of the effects of anthropogenic sounds on harbour porpoises

Collection and archiving of data on anthropogenic activities and development of a GIS

### **Revised CP Actions**

Identify the priority bycatch issues and relevant stakeholders

Improve estimates of bycatch rates to support development of conservation strategy

Implement and assess pinger and other mitigation measures to reduce bycatch

Implement a wide-scale surveillance programme to monitor trends in distribution and abundance in the Greater North Sea

Improve understanding of causes of seasonal and annual variation in abundance and distribution, particularly in relation to human activities and environmental change, to facilitate the consideration of the species within marine spatial plans

Monitor health and nutritional status, diet, life history parameters, and causes of mortality

Further our understanding on population structure

Improve understanding of and develop mitigation for the risks of anthropogenic sound

Ensure screening and assessment of the occurrence and effects of hazardous substances

Monitor for potential increases in anthropogenic activities that lead to incidences of death, injury or adverse health effects

### Action MON-01: Implement a wide-scale surveillance programme to monitor trends in distribution and abundance in the Greater North Sea

- 1. Encourage Parties and non-Party Range States to collaborate and fund regular systematic North Sea-wide and regional surveys to establish trends in abundance and distribution, and undertake density surface modelling, to meet the agreed objectives of Resolution 4.7 and Resolution 5.7.
- 2. Encourage Parties' and non-Party Range States' active participation with the ICES Working Group on the Joint Cetacean Data Programme (WGJCDP) which has developed a mechanism for collation of all relevant, standardised data at a relevant spatial scale, collected through ship-based and aerial methodologies, and aims to develop analyses and data products in line with identified priorities across the cetacean research and policy community. Such work would enable seasonal trends to be evaluated to meet the agreed objectives of Resolution 4.7.
- 3. Ensure Parties and non-Party Range States that the outputs of this action provide a suitable mechanism to enhance transboundary reporting of conservation status and good environmental status, as well as contributing to the assessment of OSPAR's M4 Biodiversity Common Indicator 'Abundance and Distribution of Marine Mammals', evaluating temporal trends and any further re-distribution of individuals within the Greater North Sea.

Action RES-03: Improve understanding of causes of seasonal and annual variation in abundance and distribution, particularly in relation to human activities and environmental change, to facilitate the consideration of the species within marine spatial plans

- 1. Continued collection and collation of appropriate standardised data on anthropogenic activities with the aim of supporting implementation of the MSFD and assessment of Good Environmental Status through OSPAR.
- 2. Complete fine-scale seasonal risk assessment/risk mapping of relevant human activities and Harbour Porpoise distribution to meet the agreed objectives of Resolution 4.7, Resolution 5.7, and Resolution 8.5 (Rev.MOP9).
- 3. Collate and monitor data on important prey species of Harbour Porpoises to identify spatial areas of concern for fisheries management measures, to meet the agreed objectives of Resolution 4.7, Resolution 5.7 and Resolution 9.4.
- 4. Through collaboration with other ASCOBANS working groups, such as the Resource Depletion Working Group, regularly review of evidence for potential impacts of environmental change on Harbour Porpoises to inform on appropriate mitigation measures.

Implementation of the Conservation Plan: co-ordinator and Steering Committee

Implementation of existing regulations on bycatch of cetaceans

Establishment of bycatch observation programmes on small vessel (<15m) and recreational fisheries

Regular evaluation of all fisheries with respect to extent of harbour porpoise bycatch

Review of current pingers, development of alternative pingers and gear modifications

Finalise a management procedure approach for determining maximum allowable bycatch limits in the region

Monitoring trends in distribution and abundance of harbour porpoises in the region

Review of the stock structure of harbour porpoises in the region

Collection of incidental porpoise catch data through stranding networks

Investigation of the health, nutritional status and diet of harbour porpoises in the region

Investigation of the effects of anthropogenic sounds on harbour porpoises

Collection and archiving of data on anthropogenic activities and development of a GIS

### **Revised CP Actions**

Identify the priority bycatch issues and relevant stakeholders

Improve estimates of bycatch rates to support development of conservation strategy

Implement and assess pinger and other mitigation measures to reduce bycatch

Implement a wide-scale surveillance programme to monitor trends in distribution and abundance in the Greater North Sea

Improve understanding of causes of seasonal and annual variation in abundance and distribution, particularly in relation to human activities and environmental change, to facilitate the consideration of the species within marine spatial plans

Monitor health and nutritional status, diet, life history parameters, and causes of mortality

Further our understanding on population structure

Improve understanding of and develop mitigation for the risks of anthropogenic sound

Ensure screening and assessment of the occurrence and effects of hazardous substances

Monitor for potential increases in anthropogenic activities that lead to incidences of death, injury or adverse health effects

# Action MON-02: Monitoring of health and nutritional status, diet, life history parameters and causes of mortality

- 1. Fund national stranding and bycatch observer programmes and undertake full necropsies on a representative sample of carcasses (considering sex, age and season), for assessing cause of death, health status, diet, life history parameters, and genetic population assignment to meet the agreed objectives of Resolution 8.10 (Rev.MOP9).
- 2. Ensure implementation of the joint ASCOBANS and ACCOBAMS 'Best Practice on Cetacean Post-mortem Investigation and Tissue Sampling' to achieve standardized, comparable datasets.
- 3. Encourage collaboration between stranding networks in the event of an unusual mortality event to identify potential causes of death, as well encouraging collaborative research on the extent and potential reasons for grey seal predation, starvation/emaciation and acoustic trauma observed in Harbour Porpoises.
- 4. Support strandings programmes to enable the analysis of diet, including tissue samples for fatty acid, stable isotope, stomach contents, and prey DNA analysis.
- 5. Support North Sea-wide monitoring of life history parameters through the collection and analysis of teeth and gonadal samples from stranded and bycaught animals, to assess evidence of temporal changes in life history parameters and explore links to anthropogenic drivers.
- 6. Support expansion of drift prediction modelling capabilities for determining the origin of stranded Harbour Porpoises, e.g. MOTHY (Peltier et al. 2013, Peltier et al. 2018) to identify potential bycatch high risk areas/seasons, as well aiding genetic assignment.
- 7. Support the development of a biodiversity 'population condition' indicator for the region.

### Action RES-04 Further our understanding of population structure

- 1. To identify funding and develop a programme of research to further elucidate the population structure of Harbour Porpoises in the region. Strategic sampling approaches (i.e. temporal and spatial) and statistical power analysis should be undertaken to determine level of sampling required to detect appropriate units to conserve.
- 2. Facilitate the provision of dead bycaught animals for population structure assessment and other appropriate studies. This may require repeal of national legislation or the issuing of licenses to facilitate landing of bycaught Harbour Porpoise for research.
- 3. Actively support and encourage development of suitable techniques for discriminating population structure, as agreed in Resolution 5.7.

# Action MIT-02: Improve understanding of and develop mitigation for the risks of anthropogenic sound

- 1. Parties and Range States should introduce precautionary guidance on measures and procedures for all activities surrounding the development of renewable energy production and other noise-producing industry to minimise risks to the species and mitigate possible effects following current best practice as agreed in Resolution 6.2, and Resolution 8.11 (Rev.MOP9).
- 2. Parties to make every effort to mitigate the effects of activities involving explosions of munitions (see Resolution 8.8).
- 3. Parties and Range States should coordinate and support research on the effects of underwater noise on Harbour Porpoises, including further development of individual based modelling frameworks, to meet the agreed objectives of Resolution 5.4, Resolution 6.2, Resolution 8.6, Resolution 8.8, Resolution 8.9, and Resolution 8.11 (Rev. MOP9).
- 4. Annually monitor and assess knowledge of the effects of anthropogenic sound through review of literature, including acoustic capabilities of Harbour Porpoises, behavioural responses of Harbour Porpoises and the effectiveness of mitigation technologies as agreed in Resolution 6.2, Resolution 8.6.
- 5. Support the work of EU MSFD Common Implementation Strategy Technical Group on Underwater Noise (TG-NOISE), and for Parties to implement agreed thresholds as they are developed (e.g. common methodology for assessment of impulsive underwater noise and continuous noise).

### Action MON-03: Ensure screening and assessment of the occurrence and effects of hazardous substances

- 1. Continue collecting, archiving and analysing representative samples of porpoise tissues for relevant contaminants, with associated data on cause of death, health and nutritional status, and life history (linked to Action MON-02: Monitoring of health and nutritional status, diet, life history parameters, and causes of mortality; and RES-04: Further our understanding of population structure). Further work is required to understand the effects of confounding factors, such age, body condition, reproductive activity, and health status, on individual pollutant loads.
- 2. Continue to monitor and assess emerging chemical pollutants and marine litter (including macro-, micro- and nanoplastics) in Harbour Porpoises through review of literature to progress agreed objectives of Resolution 7.4, Resolution 5.7, Resolution 8.7, and Resolutions 9.3 and 9.4. Such work should devise a North Sea-based risk list of priority pollutants for monitoring in the species.
- 3. Monitor effects from exposure to legacy pollutants on immune, endocrine and reproductive functions in Harbour Porpoises against agreed toxicity thresholds, through continued analysis of mortality samples to meet agreed objectives of Resolution 8.7.
- 4. Encourage Parties and non-Party Range States to further develop thresholds to be employed for contaminants of concern, including the continued development of dose-response relationships between contaminants and physiological (reproductive and immunological) endpoints for the Harbour Porpoise.
- 5. Encourage Parties and non-Party Range States to work through OSPAR and other relevant fora to aid the development of a marine mammal persistent chemical contaminants indicator of GES to meet Criteria D8C2, in order to ascertain that the health of the species is not adversely affected due to contaminants, including cumulative and synergetic effects. For such work, collection of a sufficient number of stranded and/or bycaught Harbour Porpoises is required to assess trends and status of persistent chemicals in the Harbour Porpoise Greater North Sea.

Implementation of the Conservation Plan: co-ordinator and Steering Committee

Implementation of existing regulations on bycatch of cetaceans

Establishment of bycatch observation programmes on small vessel (<15m) and recreational fisheries

Regular evaluation of all fisheries with respect to extent of harbour porpoise bycatch

Review of current pingers, development of alternative pingers and gear modifications

Finalise a management procedure approach for determining maximum allowable bycatch limits in the region

Monitoring trends in distribution and abundance of harbour porpoises in the region

Review of the stock structure of harbour porpoises in the region

Collection of incidental porpoise catch data through stranding networks

Investigation of the health, nutritional status and diet of harbour porpoises in the region

Investigation of the effects of anthropogenic sounds on harbour porpoises

Collection and archiving of data on anthropogenic activities and development of a GIS

### **Revised CP Actions**

Identify the priority bycatch issues and relevant stakeholders

Improve estimates of bycatch rates to support development of conservation strategy

Implement and assess pinger and other mitigation measures to reduce bycatch

Implement a wide-scale surveillance programme to monitor trends in distribution and abundance in the Greater North Sea

Improve understanding of causes of seasonal and annual variation in abundance and distribution, particularly in relation to human activities and environmental change, to facilitate the consideration of the species within marine spatial plans

Monitor health and nutritional status, diet, life history parameters, and causes of mortality

Further our understanding on population structure

Improve understanding of and develop mitigation for the risks of anthropogenic sound

Ensure screening and assessment of the occurrence and effects of hazardous substances

Monitor for potential increases in anthropogenic activities that lead to incidences of death, injury or adverse health effects

### Action MON-04: Monitor for potential increases in anthropogenic activities that lead to incidences of death, injury or adverse health effects including cumulative effects

- 1. Encourage Parties and Range States to continue to give their full support to the activities related to applying an ecosystem approach to the management of human activities under the frameworks of OSPAR, HELCOM, the European Union and the Convention in Biological Diversity as agreed in Resolution 8.9, Resolution 8.11 and 9.3.
- 2. As part of the annual reporting for the Conservation Plan, collect and review information to monitor changes in exposure to key anthropogenic pressures, and the effects arising from such, to support OSPAR's cumulative effects assessment work.
- 3. Requests that Parties and Range States ensure that cross-sectoral and transboundary consultations take place early within marine spatial planning activities, with the aim of identifying potential impacts and minimising or mitigating such impacts effectively as agreed in Resolutions 8.6 and 8.9, particularly where such work occurs within or adjacent to protected sites of the Harbour Porpoise (see Action MON-05: Monitor habitat quality, including protected sites, to ensure ecological functions are maintained).
- 4. Identify emerging pressures (e.g. offshore wind, wet renewables and ecotourism) and ensure monitoring is in place to establish risk. These emerging pressures need to be considered in the context of those already existing, and to take impacts into account cumulatively.

# Action MON-05: Monitor habitat quality, including protected sites, to ensure management is effective and that the ecological functions are maintained

- 1. As part of the annual reporting for the Conservation Plan, collect and review information on habitat quality and protected area condition, both which have yet to be defined, within the Greater North Sea.
- 2. Review conservation objectives and the implementation of management measures for SACs, assessing whether the conservation objectives are fit for purpose and that the management is effective.
- 3. Collect and review information on anthropogenic activities within and adjacent to SACs, and whether they have a significant impact on harbor porpoises at those sites (Action RES-03: Improve understanding of causes of seasonal and annual variation in abundance and distribution, particularly in relation to human activities and environmental change, to facilitate the consideration of the species within marine spatial plans).
- 4. Encourage Parties and Range States to identify the location of any further suitable sites for the establishment of protected areas, and to implement appropriate management actions in these areas on their own or in the context of other intergovernmental bodies to ensure the protection of Harbour Porpoise as agreed in Resolution 5.7.

### Tasks related to public awareness and capacity building

- 1. All key milestones (e.g. timetables for actions; assessment of progress against objectives etc.) to be publicised through ASCOBANS and Range State media outlets in a coordinated manner agreed through the SG.
- 2. ASCOBANS webpages to host key documents and updates, to be publicised by SG members.
- 3. Presentation of the progress at relevant events and conferences.
- 4. Identification and publication of papers through journals and list servers/webpages to publicise lessons learned and successes.
- 5. Wider circulation of articles and news items through the media/social media to support the dissemination of factual information to the wider public.
- 6. Coordination with relevant NGO's with an interest in Harbour Porpoise, to join up approaches for public information campaigns.

### North Sea Harbour Porpoise Conservation Plan 2023

Priority	Actions	Code
Essential	Identify the priority bycatch issues and relevant stakeholders	RES-01
Essential	Improve estimates of bycatch rates to support development of conservation strategy	RES-02
Essential	Implement and assess pinger and other mitigation measures to reduce bycatch	MIT-01
High	Implement a wide-scale surveillance programme to monitor trends in distribution and abundance in the Greater North Sea	MON-01
High	Improve understanding of causes of seasonal and annual variation in abundance and distribution, particularly in relation to human activities and environmental change, to facilitate the consideration of the species within marine spatial plans	RES-03
High	Monitor health and nutritional status, diet, life history parameters, and causes of mortality	MON-02
Medium	Further our understanding on population structure	RES-04
Medium	Improve understanding of and develop mitigation for the risks of anthropogenic sound	MIT-02
Medium	Ensure screening and assessment of the occurrence and effects of hazardous substances	MON-03
Low	Monitor for potential increases in anthropogenic activities that lead to incidences of death, injury or adverse health effects	MON-04
Low	Monitor habitat quality, including protected sites, to ensure management is effective and that the ecological functions are maintained.	MON-05

Table 8: Attributes for monitoring, mitigation and research.

Attribute	Relevant actions
Conservation status: Population structure, demography and viability	RES-02; MON-01; RES-03; RES-04; MON-05
Bycatch: Bycatch rates in high and medium risk fisheries and gear types, effectiveness of mitigation measures including gear modifications	RES-01; RES-02; MIT-01; MON-01; RES-03; RES-04
Health: Health and nutritional status, life history parameters and contaminant levels (and possible sources)	MON-02; MIT-02; MON-03; MON-04; RES-04
Noise pollution: Levels, risks and impacts of underwater noise including renewable energy developments	MON-01; RES-03; MIT-02; MON-04
Evolving pressures: Environmental change and overfishing, pollutants of emerging concern	MON-01; RES-03; MON- 02; MON-04
Cumulative impacts: Impact of activities in combination	MON-04; RES-02; RES-03; MON-02; MON-03;

#### 6.1. Summary of Actions

Below is a list of the identified actions, with an indication of priority and likely constraints of achieving each. Actions are categorised under Monitoring (MON); Mitigation (MIT) and Research (RES) codes.

Priority	Action	Code	Constraints
Essential	Identify the priority bycatch issues and relevant stakeholders	RES-01	Political, will be influenced by societal desire to support
Essential	Improve estimates of bycatch rates to support development of conservation strategy	RES-02	Metrics used to record fishing effort; ambiguous definitions for some gear types; insufficient funding to support the extent of monitoring needed for robust estimates
Essential	Implement and assess pinger and other mitigation measures to reduce bycatch	MIT-01	Cooperation from fishing industry; enforcement measures
High	Implement a wide-scale surveillance programme to monitor trends in distribution and abundance in the Greater North Sea	MON-01	Commitment of funding
High	Improve understanding of causes of seasonal and annual variation in abundance and distribution, particularly in relation to human activities and environmental change, to facilitate consideration of the species within marine spatial plans	RES-03	Although this is one of the most surveyed regions in the North-east Atlantic, the spatial temporal coverage is still inadequate, thus there are difficulties in mapping some human activities/impacts
High	Monitoring of health and nutritional status, diet, life history parameters, and causes of mortality	MON-02	Commitment of funding; access to samples; development of suitable methods

Priority	Action	Code	Constraints
Medium	Further our understanding of population structure	RES-04	Development of non-invasive sampling methods; discrimination ability of different techniques.
Medium	Improve understanding of and develop mitigation for the risks of anthropogenic sound	MIT-02	Difficulty in attributing sound exposure to physical or behavioural consequences at both the individual and population level
Medium	Ensure screening and assessment of the occurrence and effects of hazardous substances	MON-03	Effective identification of emerging hazards; addressing impacts on Harbour Porpoises specifically
Low	Monitor for potential increases in anthropogenic activities that lead to incidences of death, injury or adverse health effects	MON-04	Availability and accessibility of information
Low	Monitor habitat quality, including protected sites, to ensure management is effective and that the ecological functions are maintained.		Political will, influenced by societal desire to support