

Line transect survey south of Gotland

Alexandra Colbing
County Administrative Board of Gotland



Hoburgs bank and the Midsea banks

- Natura 2000-area in 2016
 - Baltic proper harbour porpoise and seabirds.
- Joint responsibility
- Differences in juristictions

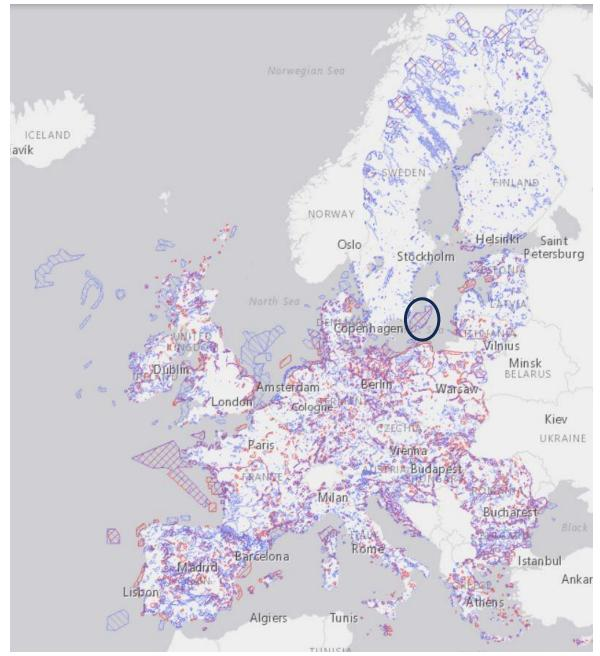


Photo: EEA Interactive map of Natura 2000 sites



Conservation targets

- The area should contribute to reaching favourable conservation status for Baltic proper harbour porpoise.
- The area should act as a nursery.
- Food availability should be such that a favourable population is supported.
- Displacement of harbour porpoises does not occur in the area.

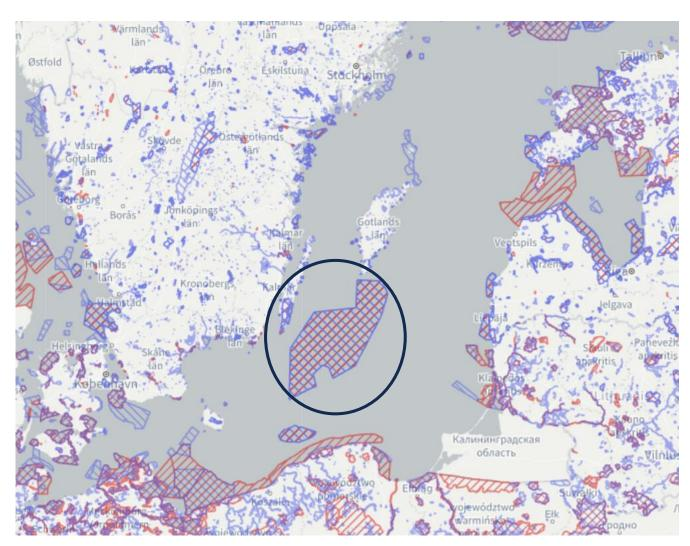


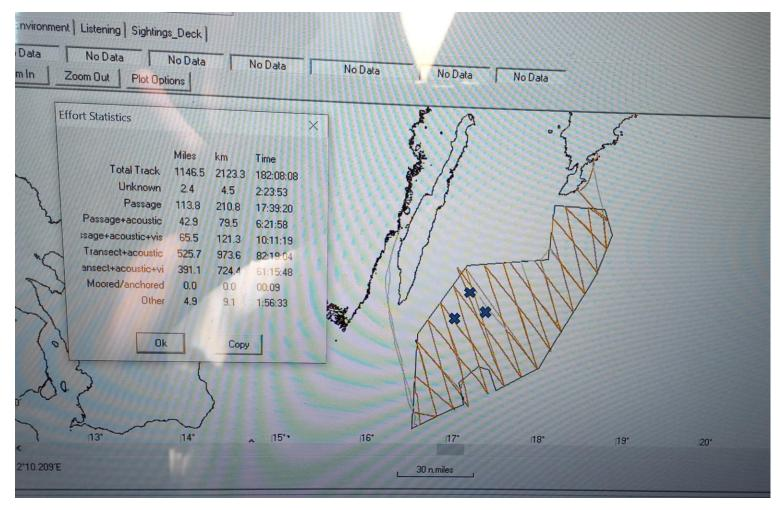
Photo: EEA Interactive map of Natura 2000 sites



Monitoring

2 methods:

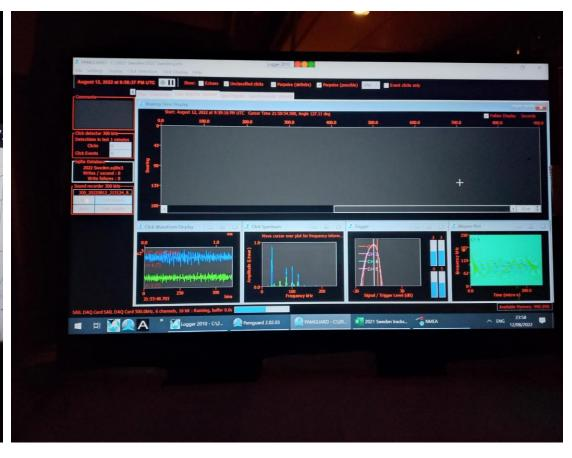
- Continuous monitoring with click-detectors at North midsea bank
 - 2013 to present
- Acoustic survey with hydrophone
 - 2022





Line transect survey 2022






Photos: County Administrative Board of Gotland



Results from 2022



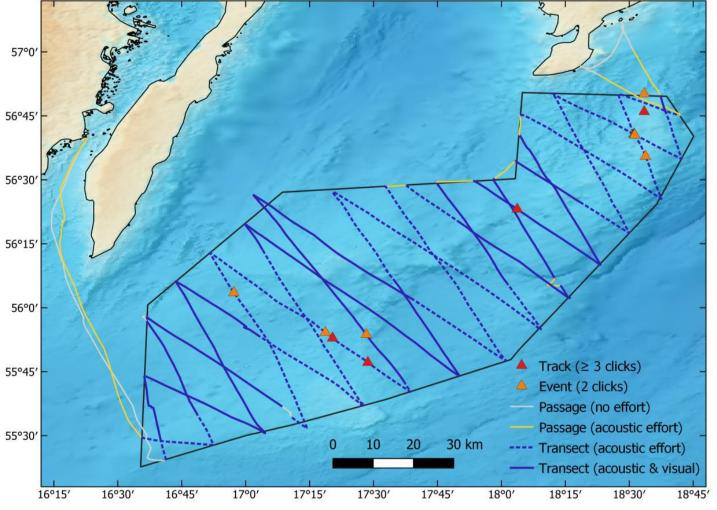


Photo: County Administrative Board of Gotland



Contact details: alexandra.colbing@lansstyrelsen.se